



## **Olmsted County Planning Department**

May 3, 2021

### **Oronoco Town Board**

Prepared by: Olmsted County Planning Department Staff

Request: OR2021-002MB by Mathy Construction Company. The request is for a

metes and bounds subdivision to create a 10 acre non-farm parcel to be annexed into the City of Oronoco for a Regional Wastewater Treatment

Facility in Section 28 T108 R 14W.

Location: The property is located in the NW ¼ of the SW ¼ of Section 28, T108N

R14W. South of Minnesota Ave S and east of Highway 52 NW.

Zoning: A-2 Agricultural Protection District

#### **ACTION ITEMS**

The request is to create a 10 acres non-farm parcel to be annexed into the City of Oronoco for a Regional Wastewater

Treatment Facility.

Approve the creation of a 10 acres non-farm parcel to be annexed into the City of Oronoco for a Regional Wastewater

Treatment Facility as shown on the attached survey.

#### **BACKGROUND INFORMATION**

#### **Background:**

The parcel in question is at the end of Minnesota Ave S. It is currently owned by Mathy Construction. The City of Oronoco is acquiring the property with the intention to annex it into the city for the future Regional Wastewater Treatment Facility. The parcel meets all requirements for a non-farm parcel, but once it is annexed into the City of Oronoco those standards will not apply.

#### **ANALYSIS AND FINDINGS**

#### **Township Board Action**

The Olmsted County Subdivision Ordinance gives the Townboard the opportunity to review any Metes and Bounds subdivision in which a lot less than forty (40) acres is created. The Townboard has thirty-five (35) days from the receipt of this letter to comment on the proposed subdivision. Enclosed with this report to the Townboard Clerk is a "Townboard Action Form" on which you may record your response.

#### **Referral Comments**

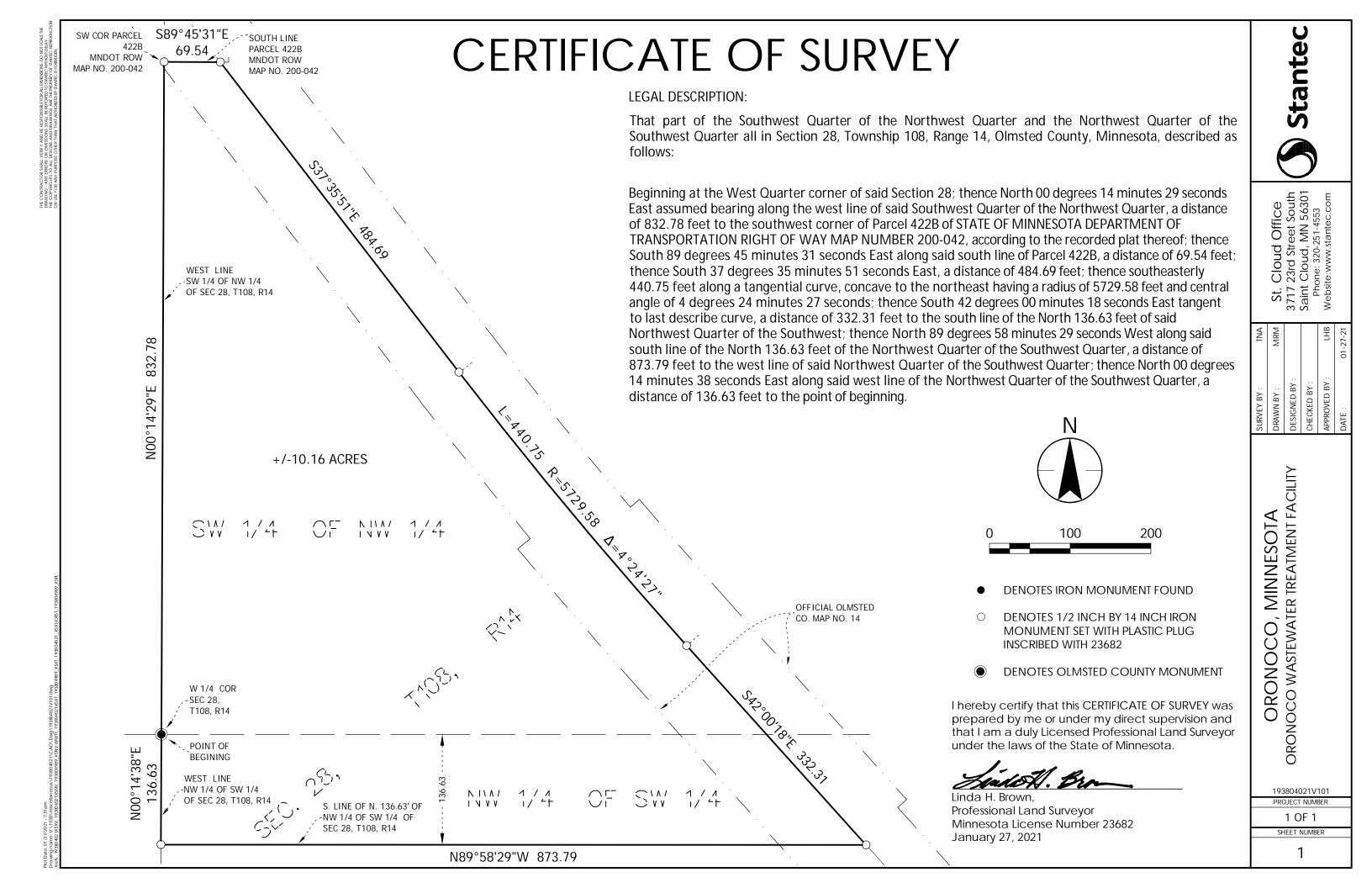
Referrals comments have not been received for the request.

# **Staff Recommendation**

The proposed metes and bounds is in compliance with the requirements of the Olmsted County and Oronoco Township zoning ordinance requirements. Planning staff recommend the approval of the creation of the 10 acre non-farm parcel according to the survey included in the staff report.

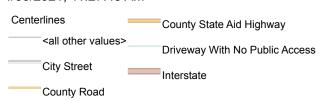
# **ATTACHMENTS**

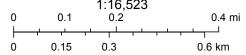
- 1. Site Location Map
- 2. Applicant Survey
- 3. Letter of Town Board Action



# Site Location Map







Sources: Esri, HERE, Garmin, Intermap, increment P Corp., GEBCO, USGS, FAO, NPS, NRCAN, GeoBase, IGN, Kadaster NL, Ordnance Survey, Esri Japan, METI, Esri China (Hong Kong), (c) OpenStreetMap contributors, and the GIS User Community, Olmsted County, MN GIS Division, Olmsted County, MN

# **COUNTY OF OLMSTED, MINNESOTA**

# **LETTER OF TOWNBOARD ACTION**

DATE:		
TO:	County of Olmsted Rochester – Olmsted Planning Department 2122 Campus Dr. SE, Suite 100 Rochester, Minnesota 55904	
RE:	Report of Action by the Townboard of	Township on the (Applicant),
TYPE OF	APPLICATON:	-
considere	nboard ofTownship met oned the application ofeove referred property.	• • • •
The Tow	nboard has reviewed this application and makes the following co	mments:
Sincerely		
	,	
	,	
Clerk of _	Township (Signature Required)	
	Township (Signature Required)	

DISTRIBUTION:
Planning Department: (white copy)
Townboard (canary copy)
Applicant (pink copy)